CALENDAR ITEM C32

Α	4	02/08/11
		WP 3044.1
S	1	B. Terry

AMENDMENT OF LEASE

APPLICANT/LESSEE:

Chambers Landing No. II Homeowners Association P.O. Box 537 Homewood, CA 96141

AREA, LAND TYPE, AND LOCATION:

Sovereign land in Lake Tahoe, adjacent to 6400 and 6500 West Lake Boulevard, near Homewood, Placer County.

AUTHORIZED USE:

Continued use and maintenance of an existing pier, 46 mooring buoys, two swim areas, two marker buoys, and one speed limit buoy.

LEASE TERM:

10 years, beginning October 8, 2008.

CONSIDERATION:

\$15,036 per year; with the State reserving the right to fix a different rent periodically during the lease term as provided in the Lease.

PROPOSED AMENDMENT:

Amend the Lease to:

- Include in the Authorized Improvements the retention of two existing swim floats;
- 2. Revise the annual rent from \$15,036 to \$18,448, effective October 8, 2010;
- 3. Replace Section 3 (Land Description) of the lease with the attached Exhibit B; and
- 4. Replace Exhibit A (Site and Location Map) of the lease with the attached Exhibit A.

All other terms and conditions of the lease shall remain in effect without amendment.

CALENDAR ITEM NO. **C32** (CONT'D)

OTHER PERTINENT INFORMATION:

- 1. Applicant owns the uplands adjoining the lease premises.
- 2. On August 11, 2009, the Commission approved a 10-year General Lease Recreational Use with Chambers Landing No. II Homeowners Association (Association), for the continued use and maintenance of an existing pier, 46 mooring buoys, two swim areas, and two marker buoys, and the retention of one speed limit buoy. That lease will expire October 7, 2018.
- 3. In mid 2010, the Association had a survey of the lease lands and the location of their facilities. After staff's review of the survey, it was found that the pier occupies a larger area of State sovereign land and the size and location of the two swim areas were different configurations and located more waterward than what was previously approved by the Commission. The Lessee is now applying to amend its lease to correct the size and locations of its facilities and to retain two existing swim floats located inside the larger swim area.
- 4. Based on the amended lease area, staff recommends amending the lease to correct the size and location of the Lease Premises. As a result, the annual rent has been increased to \$18,488, effective October 8, 2011.
- 5. **Amendment of Lease:** Pursuant to the Commission's delegation of authority and the State CEQA Guidelines [Title 14, California Code of Regulations, section 15060(c)(3)], the staff has determined this activity is not subject to the provisions of CEQA because it is not a "project" as defined by CEQA and the State CEQA Guidelines.
 - Authority: Public Resources Code section 21065 and Title 14, California Code of Regulations, sections 15060 (c)(3) and 15378.
- 6. **Retention of Two Swim Floats:** Pursuant to the Commission's delegation of authority and the State CEQA Guidelines (Title 14, California Code of Regulations, section 15061), the staff has determined this activity is exempt from the requirements of CEQA as a categorically exempt project. The project is exempt under Class 3, New Construction of Small Structures; Title 2, California Code of Regulations, section 2905 (c)(4).

Authority: Public Resources Code section 21084 and Title 14, California Code of Regulations, section 15300 and Title 2, California Code of Regulations, section 2905.

CALENDAR ITEM NO. C32 (CONT'D)

7. This activity involves lands identified as possessing significant environmental values pursuant to Public Resources Code sections 6370, et seq., but such activity will not affect those significant lands. Based upon the staff's consultation with the persons nominating such lands and through the CEQA review process, it is the staff's opinion that the project, as proposed, is consistent with its use classification.

EXHIBITS:

- A. Site and Location Map
- B. Land Description

RECOMMENDED ACTION:

It is recommended that the Commission:

CEQA FINDING:

Amendment of Lease: Find that the activity is not subject to the requirements of CEQA pursuant to Title 14, California Code of Regulations, section 15060(c)(3) because the activity is not a project as defined by Public Resources Code section 21065 and Title 14, California Code of Regulations, section 15378.

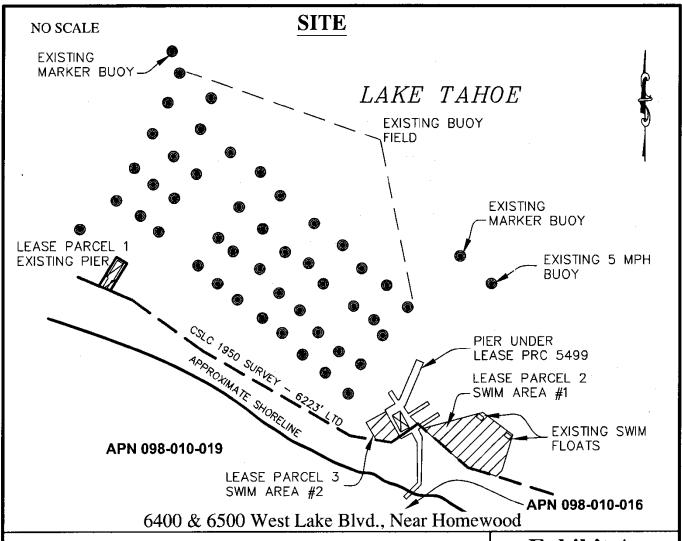
Retention of Two Swim Floats: Find that the activity is exempt from the requirements of CEQA pursuant to Title 14, California Code of Regulations, section 15061 as a categorically exempt project, Class 3, New Construction of Small Structures; Title 2, California Code of Regulations, section 2905 (c)(4).

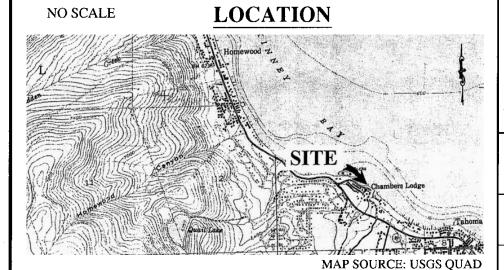
SIGNIFICANT LANDS INVENTORY FINDING:

Find that this activity is consistent with the use classification designated by the Commission for the land pursuant to Public Resources Code sections 6370, et seq.

AUTHORIZATION:

Authorize the Amendment of Lease No. PRC 3044.1, a General Lease - Recreational Use, effective October 8, 2010, to retain two existing swim floats; revise the annual rent from \$15,036 to \$18,448; to replace Section 3 (Land Description) with the attached Exhibit B; and replace Exhibit A (Site and Location Map) with the attached Exhibit A; all other terms and conditions of the lease will remain in effect without amendment.





This Exhibit is solely for purposes of generally defining the lease premises, is based on unverified information provided by the Lessee or other parties and is not intended to be, nor shall it be construed as, a waiver or limitation of any State interest in the subject or any other property.

Exhibit A

PRC 3044.1 CHAMBERS LANDING HOA APN 098-010-016 & 019 GENERAL LEASE RECREATIONAL USE PLACER COUNTY

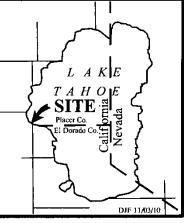


EXHIBIT B

LAND DESCRIPTION

Fifty two (52) parcels of submerged land lying in the State owned bed of Lake Tahoe, Placer County, State of California, more particularly described as follows:

PARCEL 1 – PIER

A parcel of submerged land lying adjacent to the line between points 36 and 37 as shown on map sheet 3 of 22 of the survey performed by the State of California, State Lands Commission, State Lands Division, filed in Book 2 of Surveys, Page 71, Records of said County, said parcel described as follows:

COMMENCING at said point 36 having California Coordinate System, Zone 2, NAD 1927 coordinates of Northing (Y) = 518,225 feet and Easting (X) = 2,527,249 feet, as shown on said map; thence N 62°53'45" W a distance of 53.93 feet to the POINT OF BEGINNING; thence N 31°43'24" E 69.26 feet; thence N 58°16'36" W 28.00 feet; thence S 31°43'24" W 500.00 feet; thence S 58°16'36" E 28.00 feet; thence N 31°43'24" E 430.74 feet to the point of beginning.

EXCEPTING THEREFROM any portion of land lying landward of the Low Water Mark as shown on the Survey of the Low Water Mark on the Shore of Lake Tahoe Vicinity of Charnbers Lodge, Placer County, sheet 3 of 22, surveyed by the State Lands Commission, Division of State Lands in September of 1950, filed in Book 2 of Surveys, Page 71, Records of said County.

PARCEL 2 – SWIM AREA #1

A parcel of submerged land lying adjacent to the line between points 30, 31 and 32 as shown on map sheet 3 of 22 of the survey performed by the State of California, State Lands Commission, State Lands Division, filed in Book 2 of Surveys, Page 71, Records of said County, said parcel described as follows:

BEGINNING at said point 31 having California Coordinate System, Zone 2, NAD 1927 coordinates of Northing (Y) = 517,838 feet and Easting (X) = 2,528,022 feet, as shown on said map; thence along the line of the Low Water Mark as shown on said survey S 72°15′57" E a distance of 69.99 feet; thence leaving said line N 46°47′04" E a distance of 16.42 feet; thence N 16°39′50" E a distance of 87.95 feet; thence N 53°09′11" W a distance of 85.70 feet; thence S 75°14′48" W a distance of 141.91 feet to a point on the line of said Low Water Mark; thence along said line S 48°44′35" E a distance of 135.63 feet to the point of beginning.

EXCEPTING THEREFROM any portion of land lying landward of the Low Water Mark as shown on the Survey of the Low Water Mark on the Shore of Lake Tahoe Vicinity of Chambers Lodge, Placer County, sheet 3 of 22, surveyed by the State Lands Commission, Division of State Lands in September of 1950, filed in Book 2 of Surveys, Page 71, Records of said County.

PARCEL 3 – SWIM AREA #2

A parcel of submerged land lying adjacent to the line between points 32, 33, and 34 as shown on map sheet 3 of 22 of the survey performed by the State of California, State Lands Commission, State Lands Division, filed in Book 2 of Surveys, Page 71, Records of said County, said parcel described as follows:

BEGINNING at said point 33 having California Coordinate System, Zone 2, NAD 1927 coordinates of Northing (Y) = 517,895 feet, and Easting (X) = 2,527,847 feet, as shown on said map; thence along the line of the Low Water Mark as shown on said survey N 54°49'09" E a distance of 24.31 feet; thence leaving said line N 29°51'50" W a distance of 65.42 feet; thence S 61°18'15" W a distance of 51.64 feet; thence S 30°33'25" E a distance of 46.65 feet to a point on the line of said Low Water Mark; thence along said line S 80°26'24" E a distance of 34.76 feet to the point of beginning.

EXCEPTING THEREFROM any portion of land lying landward of the Low Water Mark as shown on the Survey of the Low Water Mark on the Shore of Lake Tahoe Vicinity of Chambers Lodge, Placer County, sheet 3 of 22, surveyed by the State Lands Commission, Division of State Lands in September of 1950, filed in Book 2 of Surveys, Page 71, Records of said County.

PARCELS 4 THROUGH 52 – BUOYS

Forty nine (49) circular parcels of submerged land, each having a diameter of 20 feet, said parcels lying northerly and easterly of the above mentioned pier.

The BASIS OF BEARINGS of this description is the California Coordinate System of 1927, Zone 2. All distances are grid distances.

END OF DESCRIPTION

Prepared 11/03/2010 by the California State Lands Commission Boundary Unit.