# CALENDAR ITEM C38

Α	1	06/21/13
		PRC 8227.1
S	1	S. Paschall

#### **GENERAL LEASE - RECREATIONAL USE**

#### APPLICANTS:

Richard J. Boyle, Jr. and Catherine M. Boyle, Trustees of the Boyle Family Trust dated April 13, 2006.

#### AREA, LAND TYPE, AND LOCATION:

Sovereign land located in Lake Tahoe, adjacent to 8789 Rubicon Drive, near Tahoma, El Dorado County.

#### **AUTHORIZED USE:**

Continued use and maintenance of an existing pier and two mooring buoys.

#### **LEASE TERM**:

10 years, beginning August 15, 2012.

#### **CONSIDERATION:**

\$1,040 per year, with the State reserving the right to set a different rent periodically during the lease term.

#### SPECIFIC LEASE PROVISIONS:

Insurance:

Liability insurance in an amount no less than \$1,000,000 per occurrence. Other:

The proposed lease contains a provision requiring the Applicants to obtain authorization from the Tahoe Regional Planning Agency (TRPA) for the mooring buoys within two years after the adoption of a Final Environmental Impact Statement (FEIS) for the Lake Tahoe Shorezone Ordinance Amendments and approval of the amended ordinances. This is a continuation of the process the Commission used from approximately 1995 to October 2008 when TRPA adopted an FEIS and Ordinance Amendments supported by the FEIS. In September 2010, the U.S. District Court invalidated the FEIS and nullified the Amendments. When additional information is available, Commission staff will advise the Commission on any suggested modifications to the process used by the

## CALENDAR ITEM NO. C38 (CONT'D)

Commission pending resolution of the TRPA FEIS and amended ordinance issues.

#### OTHER PERTINENT INFORMATION:

- 1. Applicants own the upland adjoining the lease premises.
- 2. On November 27, 2000, the Commission authorized a Recreational Pier Lease to Sylvia Ann Cornish for an existing pier and two mooring buoys. That lease expired October 31, 2010. On August 12, 2012, the upland property was deeded to the Applicants who are now applying for a General Lease Recreational Use.
- 3. The staff recommends that the Commission find that this activity is exempt from the requirements of the California Environmental Quality Act (CEQA) as a categorically exempt project. The project is exempt under Class 1, Existing Facilities; California Code of Regulations, Title 2, section 2905, subdivision (a)(2).

Authority: Public Resources Code section 21084 and California Code of Regulations, Title 14, section 15300 and California Code of Regulations, Title 2, section 2905.

4. This activity involves lands identified as possessing significant environmental values pursuant to Public Resources Code section 6370 et seq., but such activity will not affect those significant lands. Based upon the staff's consultation with the persons nominating such lands and through the CEQA review process, it is the staff's opinion that the project, as proposed, is consistent with its use classification.

#### **EXHIBITS:**

- A. Land Description
- B. Site and Location Map

#### RECOMMENDED ACTION:

It is recommended that the Commission:

#### CEQA FINDING:

Find that the activity is exempt from the requirements of CEQA pursuant to California Code of Regulations, Title 14, section 15061 as a categorically exempt project, Class 1, Existing Facilities; California Code of Regulations, Title 2, section 2905, subdivision (a)(2).

### CALENDAR ITEM NO. C38 (CONT'D)

#### SIGNIFICANT LANDS INVENTORY FINDING:

Find that this activity is consistent with the use classification designated by the Commission for the land pursuant to Public Resources Code section 6370 et seq.

#### **AUTHORIZATION:**

Authorize issuance of a General Lease – Recreational Use to Richard J. Boyle, Jr. and Catherine M. Boyle, Trustees of the Boyle Family Trust dated April 13, 2006, beginning August 15, 2012, for a term of 10 years, for the continued use and maintenance of an existing pier and two mooring buoys as described in Exhibit A and shown on Exhibit B (for reference purposes only) attached and by this reference made a part hereof; annual rent in the amount of \$1,040, with the State reserving the right to fix a different rent periodically during the lease term, as provided in the lease; and liability insurance in an amount no less than \$1,000,000 per occurrence.

#### LAND DESCRIPTION

Three (3) parcels of submerged land situate in the bed of Lake Tahoe, lying adjacent to Lot 3 of fractional Section 32, Township 14 North, Range 17 East, MDM., as shown on Official Government Township Plat approved July 29, 1880, County of El Dorado, State of California, and more particularly described as follows:

PARCEL 1 – PIER

All those lands underlying an existing pier lying adjacent to that Lot as described in Exhibit "A" of that Grant Deed recorded August 15, 2012 as Document Number 2012-0040511 in Official Records of said County.

TOGETHER WITH a ten foot impact area.

EXCEPTING THEREFROM any portion lying landward of elevation 6223 feet LTD on the shoreline of said Lake Tahoe.

PARCELS 2 & 3 – BUOYS (2)

Two (2) circular parcels of land, each being 50 feet in diameter, underlying two (2) existing buoys lying adjacent to said Lot.

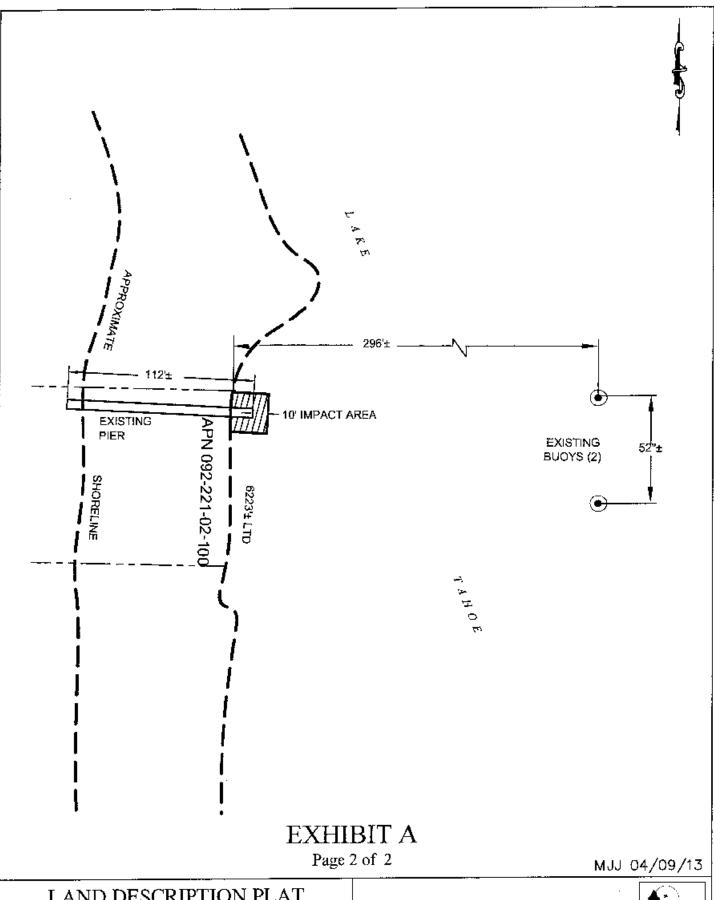
Accompanying plat is hereby made part of this description.

#### END OF DESCRIPTION

Prepared April 9, 2013 by the California State Lands Commission Boundary Unit.



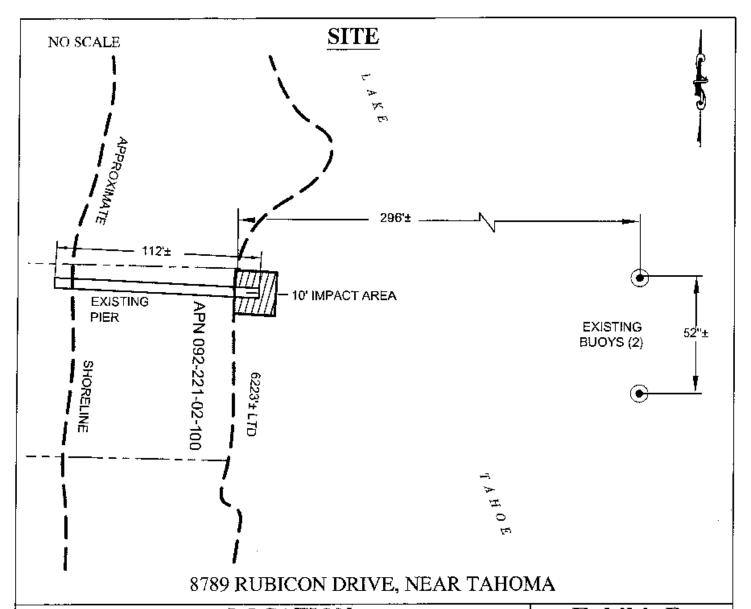
Page 1 of 2




LAND DESCRIPTION PLAT PRC 8227.1, BOYLE TRUST EL DORADO COUNTY

CALIFORNIA STATE LANDS COMMISSION







This Exhibit is solely for purposes of generally defining the lease premises, is based on unverified information provided by the Lessee or other parties and is not intended to be, nor shall it be construed as, a waiver or limitation of any State interest in the subject or any other property.

### Exhibit B

PRC 8227.1 BOYLE TRUST APN 092-221-02-100 GENERAL LEASE -RECREATIONAL USE EL DORADO COUNTY

