CALENDAR ITEM C45

Α	1	09/20/13
		PRC 8399.1
S	1	M. Schroeder

GENERAL LEASE - RECREATIONAL USE

APPLICANTS:

Frank Slootman and Brenda L. Slootman, Co-Trustees of the Slootman Living Trust dated September 8, 1999

AREA, LAND TYPE, AND LOCATION:

Sovereign land in Lake Tahoe, adjacent to 2050 North Lake Boulevard, near Tahoe City, Placer County.

AUTHORIZED USE:

Continued use and maintenance of two existing mooring buoys.

LEASE TERM:

10 years, beginning August 23, 2013.

CONSIDERATION:

\$754 per year, with the State reserving the right to fix a different rent periodically during the lease term, as provided in the lease.

SPECIFIC LEASE PROVISIONS:

Insurance:

Liability insurance in an amount no less than \$1,000,000 per occurrence. Other:

The proposed lease contains a provision requiring the Applicants to obtain authorization from the Tahoe Regional Planning Agency (TRPA) for the mooring buoys within two years after the adoption of a Final Environmental Impact Statement (FEIS) for the Lake Tahoe Shorezone Ordinance Amendments and approval of the amended ordinances. This is a continuation of the process the Commission used from approximately 1995 to October 2008 when TRPA adopted an FEIS and Ordinance Amendments supported by the FEIS. In September 2010, the U.S. District Court invalidated the FEIS and nullified the Amendments. When additional information is available, Commission staff will advise the Commission on any suggested modifications to the process used by the

CALENDAR ITEM NO. **C45** (CONT'D)

Commission pending resolution of the TRPA FEIS and amended ordinance issues.

OTHER PERTINENT INFORMATION:

- 1. Applicants own the upland adjoining the lease premises.
- 2. On June 18, 2002, the Commission authorized a 10-year Recreational Pier Lease to George B. Sloop and Sheila T. Sloop for two existing mooring buoys. That lease expired on May 31, 2012. On August 25, 2011, the upland was deeded to Frank Slootman and Brenda L. Slootman, Co-Trustees of the Slootman Living Trust. The Applicants are now applying for a new General Lease Recreational Use for the continued use and maintenance of the two existing mooring buoys.
- 3. The staff recommends that the Commission find that this activity is exempt from the requirements of the California Environmental Quality Act (CEQA) as a categorically exempt project. The project is exempt under Class 1, Existing Facilities; California Code of Regulations, Title 2, section 2905, subdivision (a)(2).

Authority: Public Resources Code section 21084 and California Code of Regulations, Title 14, section 15300 and California Code of Regulations, Title 2, section 2905.

4. This activity involves lands identified as possessing significant environmental values pursuant to Public Resources Code section 6370 et seq., but such activity will not affect those significant lands. Based upon the staff's consultation with the persons nominating such lands and through the CEQA review process, it is the staff's opinion that the project, as proposed, is consistent with its use classification.

EXHIBITS:

- A. Land Description
- B. Site and Location Map

CALENDAR ITEM NO. **C45** (CONT'D)

RECOMMENDED ACTION:

It is recommended that the Commission:

CEQA FINDING:

Find that the activity is exempt from the requirements of CEQA pursuant to California Code of Regulations, Title 14, section 15061 as a categorically exempt project, Class 1, Existing Facilities; California Code of Regulations, Title 2, section 2905, subdivision (a)(2).

SIGNIFICANT LANDS INVENTORY FINDING:

Find that this activity is consistent with the use classification designated by the Commission for the land pursuant to Public Resources Code section 6370 et seq.

AUTHORIZATION:

Authorize issuance of a General Lease – Recreational Use to Frank Slootman and Brenda L. Slootman, Co-Trustees of the Slootman Living Trust dated September 8, 1999, beginning August 23, 2013, for a term of 10 years, for the continued use and maintenance of two existing mooring buoys as described in Exhibit A and shown on Exhibit B (for reference purposes only) attached and by this reference made a part hereof; annual rent in the amount of \$754, with the State reserving the right to fix a different rent periodically during the lease term, as provided in the lease, and liability insurance in an amount no less than \$1,000,000 per occurrence.

EXHIBIT A

PRC 8399.1

LAND DESCRIPTION

Two (2) parcels of submerged land situate in the bed of Lake Tahoc, lying adjacent to Lot 2 fractional Section 5 Township 15 North, Range 17 East, MDM., as shown on Official Government Township Plat approved November 9, 1866, County of Placer, State of California, and more particularly described as follows:

PARCELS 1 & 2 - BUOYS

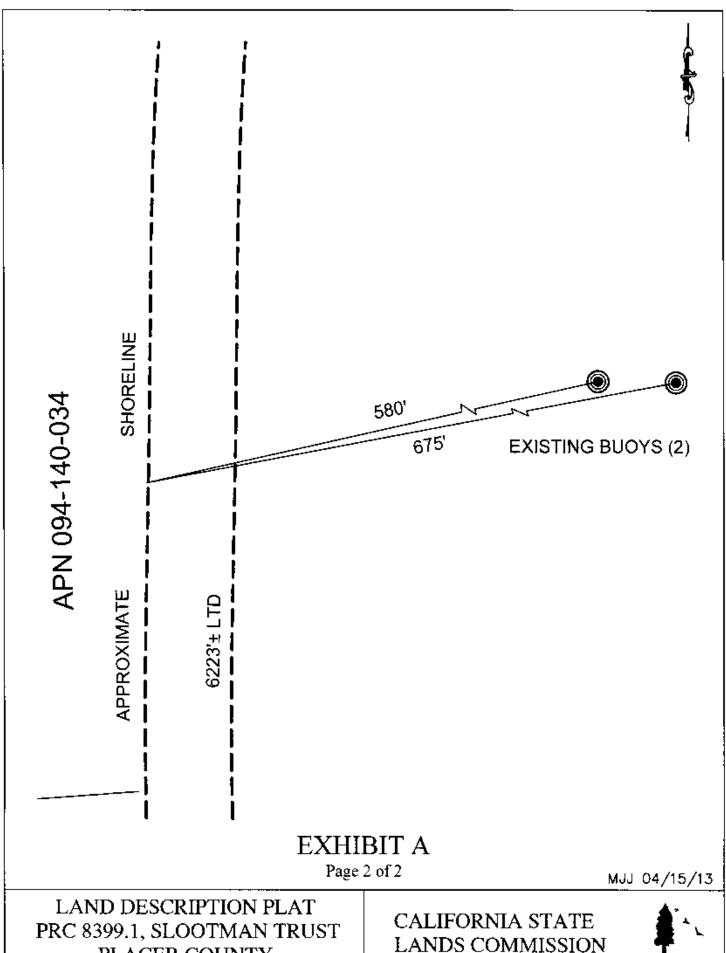
Two (2) circular parcels of land, each being 50 feet in diameter underlying two (2) existing buoys lying adjacent to that parcel as described in that Grant Deed, recorded August 25, 2011 as Document Number 2011-0065590 of Official Records of said County.

Accompanying plat is hereby made part of this description.

END OF DESCRIPTION

Prepared April 15, 2013 by the California State Lands Commission Boundary Unit.

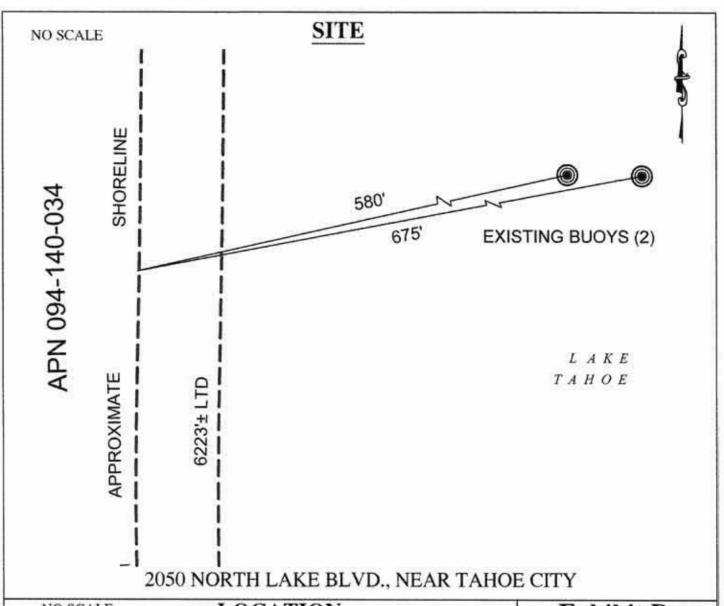


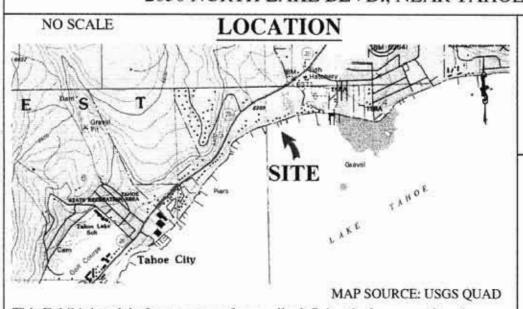


PLACER COUNTY

LANDS COMMISSION







This Exhibit is solely for purposes of generally defining the lease premises, is based on unverified information provided by the Lessee or other parties and is not intended to be, nor shall it be construed as, a waiver or limitation of any State interest in the subject or any other property

Exhibit B

PRC 8399.1 SLOOTMAN TRUST APN 094-140-034 GENERAL LEASE -RECREATIONAL USE PLACER COUNTY

