CALENDAR ITEM C12

A 5 12/17/14 PRC 5576.1 S 1 M. Schroeder

TERMINATION OF A RECREATIONAL PIER LEASE AND ISSUANCE OF A GENERAL LEASE – RECREATIONAL USE

LESSEES:

Donald F. House and Joyce D. House, Trustees of the HF Trust dated March 2, 1987

APPLICANTS:

Richard P. Ross and Juana T. Ross

AREA, LAND TYPE, AND LOCATION:

Sovereign land in Lake Tahoe, adjacent to 2111 Cascade Road, city of South Lake Tahoe, El Dorado County.

AUTHORIZED USE:

Continued use and maintenance of an existing pier and two mooring buoys.

LEASE TERM:

10 years, beginning December 17, 2014.

CONSIDERATION:

\$1,463 per year, with an annual Consumer Price Index (CPI) adjustment.

SPECIFIC LEASE PROVISIONS:

Insurance:

Liability insurance in an amount no less than \$1,000,000 per occurrence.

Other:

The proposed lease contains a provision requiring the Applicants to obtain authorization from the Tahoe Regional Planning Agency (TRPA) for the mooring buoys within two years after the adoption of a Final Environmental Impact Statement (FEIS) for the Lake Tahoe Shorezone Ordinance Amendments and approval of the amended ordinances. This is a continuation of the process the Commission used from approximately 1995 to October 2008 when TRPA

CALENDAR ITEM NO. C12 (CONT'D)

adopted an FEIS and Ordinance Amendments supported by the FEIS. In September 2010, the U.S. District Court invalidated the FEIS and nullified the Amendments. When additional information is available, Commission staff will advise the Commission on any suggested modifications to the process used by the Commission pending resolution of the TRPA FEIS and amended ordinance issues.

2. Lessee expressly acknowledges and agrees that issuance of a lease does not substitute for, or provide preference in, obtaining authorizations from TRPA or any other regulatory agency for the improvements authorized by the Commission.

OTHER PERTINENT INFORMATION:

- Applicants own the upland parcel adjoining the lease premises.
- 2. On April 26, 2005, the Commission authorized a Recreational Pier Lease to Donald F. House and Joyce D. House, Trustees of the HF Trust dated March 2, 1987. On September 19, 2005, the upland was deeded to Richard P. Ross and Juana T. Ross. The lease expires March 24, 2015. The Applicants are now applying for a General Lease Recreational Use. Staff is recommending termination of the existing lease because the Lessees cannot be located for execution of a lease quitclaim deed.

3. Lease Termination:

The staff recommends that the Commission find that the subject lease termination does not have a potential for resulting in either a direct or a reasonably foreseeable indirect physical change in the environment, and is, therefore, not a project in accordance with the California Environmental Quality Act (CEQA).

Authority: Public Resources Code section 21065 and California Code of Regulations, Title 14, sections 15060, subdivision (c)(3), and 15378.

4. Issuance of a New Lease:

The staff recommends that the Commission find that this activity is exempt from the requirements of CEQA as a categorically exempt project. The project is exempt under Class 1, Existing Facilities; California Code of Regulations, Title 2, section 2905, subdivision (a)(2).

Authority: Public Resources Code section 21084 and California Code of Regulations, Title 14, section 15300 and California Code of Regulations, Title 2, section 2905.

CALENDAR ITEM NO. C12 (CONT'D)

5. This activity involves lands identified as possessing significant environmental values pursuant to Public Resources Code section 6370 et seq., but such activity will not affect those significant lands. Based upon the staff's consultation with the persons nominating such lands and through the CEQA review process, it is the staff's opinion that the project, as proposed, is consistent with its use classification.

EXHIBITS:

- A. Land Description
- B. Site and Location Map

RECOMMENDED ACTION:

It is recommended that the Commission:

CEQA FINDING:

Lease Termination:

Find that the subject lease termination is not subject to the requirements of CEQA pursuant to California Code of Regulations, Title 14, section 15060, subdivision (c)(3), because the subject activity is not a project as defined by Public Resources Code section 21065 and California Code of Regulations, Title 14, section 15378.

Issuance of a New Lease:

Find that the activity is exempt from the requirements of CEQA pursuant to California Code of Regulations, Title 14, section 15061 as a categorically exempt project, Class 1, Existing Facilities; California Code of Regulations, Title 2, section 2905, subdivision (a)(2).

SIGNIFICANT LANDS INVENTORY FINDING:

Find that this activity is consistent with the use classification designated by the Commission for the land pursuant to Public Resources Code section 6370 et seq.

AUTHORIZATION:

- Authorize termination effective December 16, 2014, of Lease No. PRC 5576.9, a Recreational Pier Lease, to Donald F. House and Joyce D. House, Trustees of the HF Trust dated March 2, 1987.
- 2. Authorize issuance of a General Lease Recreational Use to Richard P. Ross and Juana T. Ross, beginning December 17, 2014, for a term of 10 years, for the continued use and maintenance of an existing pier and two mooring buoys as described in Exhibit A and shown on Exhibit B (for reference

CALENDAR ITEM NO. C12 (CONT'D)

purposes only) attached and by this reference made a part hereof; annual rent in the amount of \$1,463, with an annual Consumer Price Index adjustment; and liability insurance in an amount no less than \$1,000,000 per occurrence.

LAND DESCRIPTION

Three (3) parcels of submerged land situate in the bed of Lake Tahoe, lying adjacent to Lot 6 of fractional Section 26, Township 13 North, Range 17 East, MDM., as shown on Official Government Township Plat approved May 19, 1875, County of El Dorado, State of California, and more particularly described as follows:

PARCEL 1 – PIER

All those lands underlying an existing pier and one catwalk lying adjacent to a parcel as described in that Grant Deed recorded September 19, 2005 as Document Number 2005-0078087 of Official Records of said County.

TOGETHER WITH any applicable impact area(s).

EXCEPTING THEREFROM any portion(s) lying landward of elevation 6223 feet LTD on the shoreline of said Lake Tahoe.

PARCELS 2 & 3 – BUOYS (2)

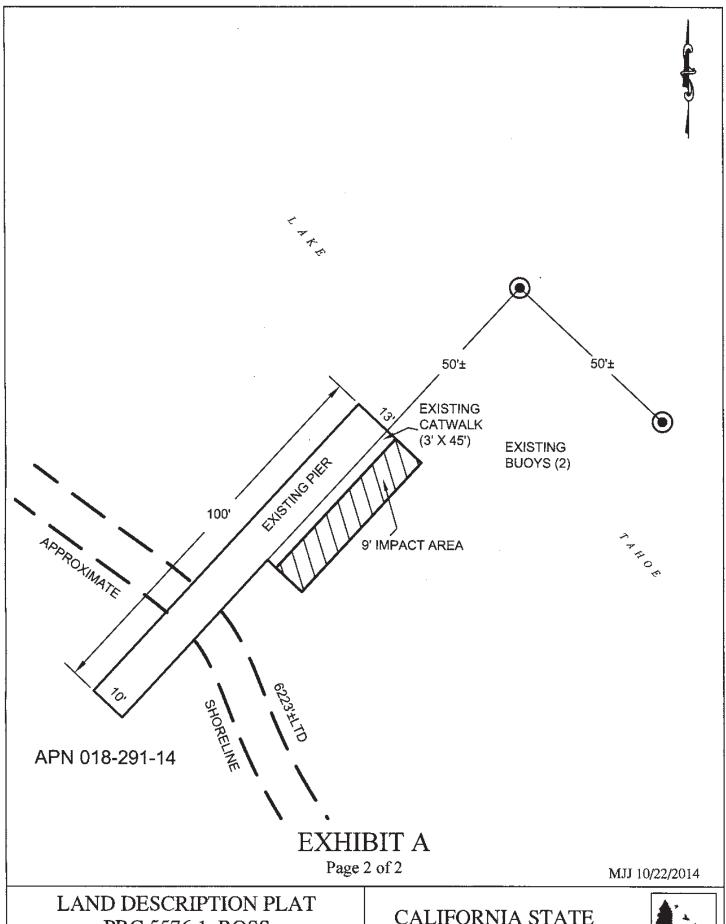
Two (2) circular parcels of land, being 50 feet in diameter, underlying two (2) existing buoys lying adjacent to said parcels.

Accompanying plat is hereby made part of this description.

END OF DESCRIPTION

Prepared October 23, 2014 by the California State Lands Commission Boundary Unit.

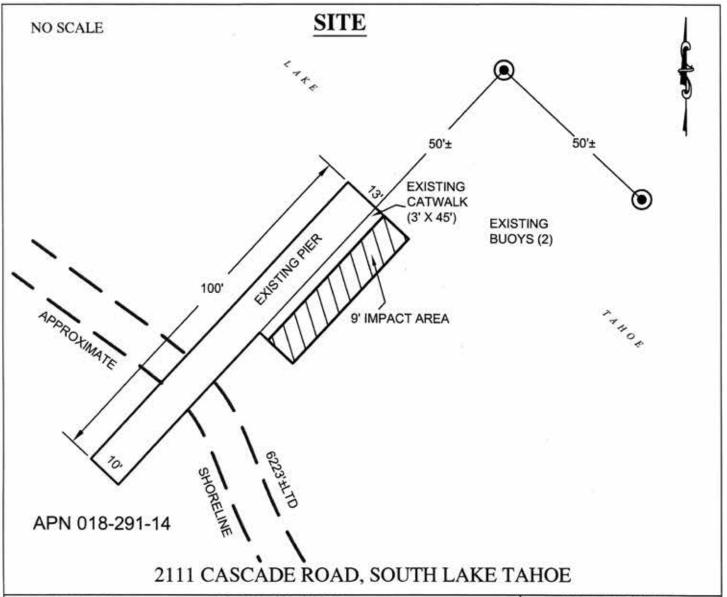




PRC 5576.1, ROSS EL DORADO COUNTY

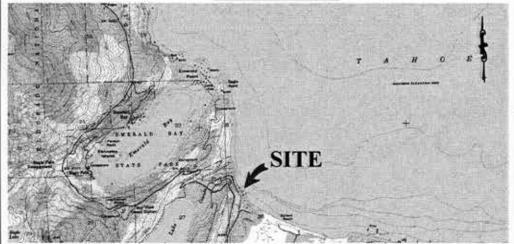
CALIFORNIA STATE LANDS COMMISSION







LOCATION



MAP SOURCE: USGS QUAD

This Exhibit is solely for purposes of generally defining the lease premises, is based on unverified information provided by the Lessee or other parties and is not intended to be, nor shall it be construed as, a waiver or limitation of any State interest in the subject or any other property.

Exhibit B

PRC 5576.1 ROSS APN 018-291-14 GENERAL LEASE -RECREATIONAL USE EL DORADO COUNTY

