# CALENDAR ITEM C17

Α	1	04/23/15
		W 26828
S	1	S. Kreutzburg

### **GENERAL LEASE - RECREATIONAL USE**

# APPLICANT:

Jaroslaw Glembocki, or his successor(s), Trustee under Revocable Trust Agreement dated August 24<sup>th</sup>, 2001, as amended.

# AREA, LAND TYPE, AND LOCATION:

Sovereign land in Lake Tahoe, adjacent to 5070 West Lake Boulevard, near Homewood, Placer County.

### AUTHORIZED USE:

Use and maintenance of two existing mooring buoys not previously authorized by the Commission.

#### LEASE TERM:

10 years, beginning April 23, 2015.

### CONSIDERATION:

\$754 per year, with an annual Consumer Price Index adjustment.

#### SPECIFIC LEASE PROVISIONS:

# Insurance:

Liability insurance in an amount no less than \$1,000,000.

#### Other:

1. The proposed lease contains a provision requiring the Applicant to obtain authorization from the Tahoe Regional Planning Agency (TRPA) for the mooring buoys within two years after the adoption of a Final Environmental Impact Statement (FEIS) for the Lake Tahoe Shorezone Ordinance Amendments and approval of the amended ordinances. This is a continuation of the process the Commission used from approximately 1995 to October 2008 when TRPA adopted an FEIS and Ordinance Amendments supported by the FEIS. In September, 2010, the U.S. District Court invalidated the FEIS and nullified the Amendments. When additional information is available, Commission

# CALENDAR ITEM NO. C17 (CONT'D)

staff will advise the Commission on any suggested modifications to the process used by the Commission pending resolution of the TRPA FEIS and amended ordinance issues.

2. Lessee expressly acknowledges and agrees that issuance of a lease does not substitute for, or provide preference in, obtaining authorizations from TRPA or any other regulatory agency for the improvements authorized by the Commission.

# OTHER PERTINENT INFORMATION:

- 1. Applicant owns the upland adjoining the lease premises.
- 2. The Applicant is applying for a General Lease Recreational Use for the use and maintenance of two existing mooring buoys. The Applicant's two mooring buoys have been in Lake Tahoe for many years, but were not previously authorized by the Commission. Staff recommends bringing the existing two mooring buoys under lease.
- 3. The staff recommends that the Commission find that this activity is exempt from the requirements of the California Environmental Quality Act (CEQA) as a categorically exempt project. The project is exempt under Class 1, Existing Facilities; California Code of Regulations, Title 2, section 2905, subdivision (a)(2).

Authority: Public Resources Code section 21084 and California Code of Regulations, Title 14, section 15300 and California Code of Regulations, Title 2, section 2905.

4. This activity involves lands identified as possessing significant environmental values pursuant to Public Resources Code section 6370 et seq., but such activity will not affect those significant lands. Based upon the staff's consultation with the persons nominating such lands and through the CEQA review process, it is the staff's opinion that the project, as proposed, is consistent with its use classification.

# **EXHIBITS:**

- A. Land Description
- B. Site and Location Map

# CALENDAR ITEM NO. C17 (CONT'D)

#### RECOMMENDED ACTION:

It is recommended that the Commission:

# **CEQA FINDING:**

Find that the activity is exempt from the requirements of CEQA pursuant to California Code of Regulations, Title 14, section 15061 as a categorically exempt project, Class 1, Existing Facilities; California Code of Regulations, Title 2, section 2905, subdivision (a)(2).

# SIGNIFICANT LANDS INVENTORY FINDING:

Find that this activity is consistent with the use classification designated by the Commission for the land pursuant to Public Resources Code section 6370 et seq.

#### **AUTHORIZATION:**

Authorize issuance of a General Lease – Recreational Use to Jaroslaw Glembocki, or his successor(s), Trustee under Revocable Trust Agreement dated August 24<sup>th</sup>, 2001, as amended, beginning April 23, 2015, for a term of 10 years, for the use and maintenance of two existing mooring buoys not previously authorized by the Commission as described in Exhibit A and shown on Exhibit B (for reference purposes only) attached and by this reference made a part hereof; annual rent in the amount of \$754, with an annual Consumer Price Index adjustment; and liability insurance in an amount no less than \$1,000,000 per occurrence.

#### **EXHIBIT A**

#### W 26828

# LAND DESCRIPTION

Two parcels of submerged land situate in the bed of Lake Tahoe, lying adjacent to Lot 4 of fractional Section 1, Township 14 North, Range 16 East, MDM., as shown on Official Government Township Plat approved January 17, 1866, County of Placer, State of California, and more particularly described as follows:

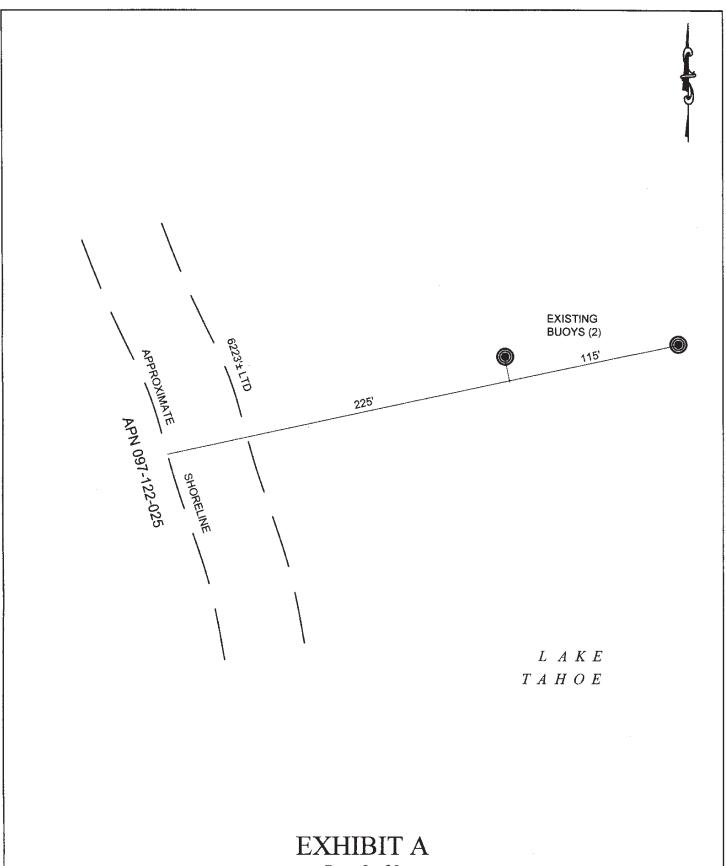
Two circular parcels of land being 50 feet in diameter, underlying two existing buoys adjacent to those parcels as described in Exhibit "A" in that Grant Deed recorded October 15, 2014 in Document Number 2014-0072324 of said County.

Accompanying plat is hereby made part of this description.

# **END OF DESCRIPTION**

Prepared January 9, 2015 by the California State Lands Commission Boundary Unit.





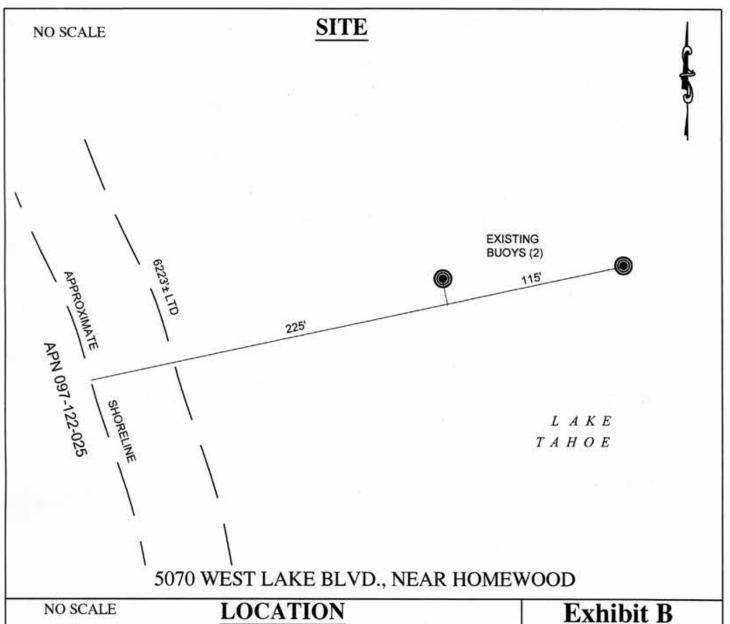
Page 2 of 2

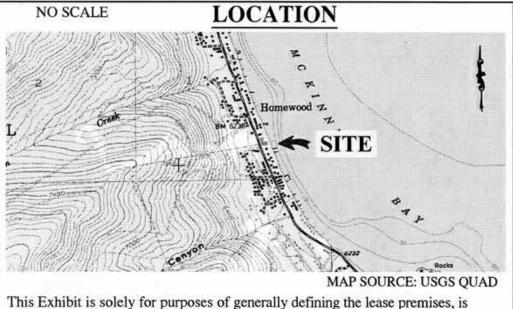
MJJ 01/08/15

LAND DESCRIPTION PLAT W 26828, GLEMBOCKI PLACER COUNTY

CALIFORNIA STATE LANDS COMMISSION







based on unverified information provided by the Lessee or other parties and is not intended to be, nor shall it be construed as, a waiver or limitation of any State

interest in the subject or any other property.

MJJ 01/08/2014

W 26828 GLEMBOCKI APN 097-122-025 GENERAL LEASE -

RECREATIONAL USE PLACER COUNTY